The copyright in this drawing is vested in Dorset Property, Dorset County Council and may not be reproduced without express permission.

Notes and Revisions

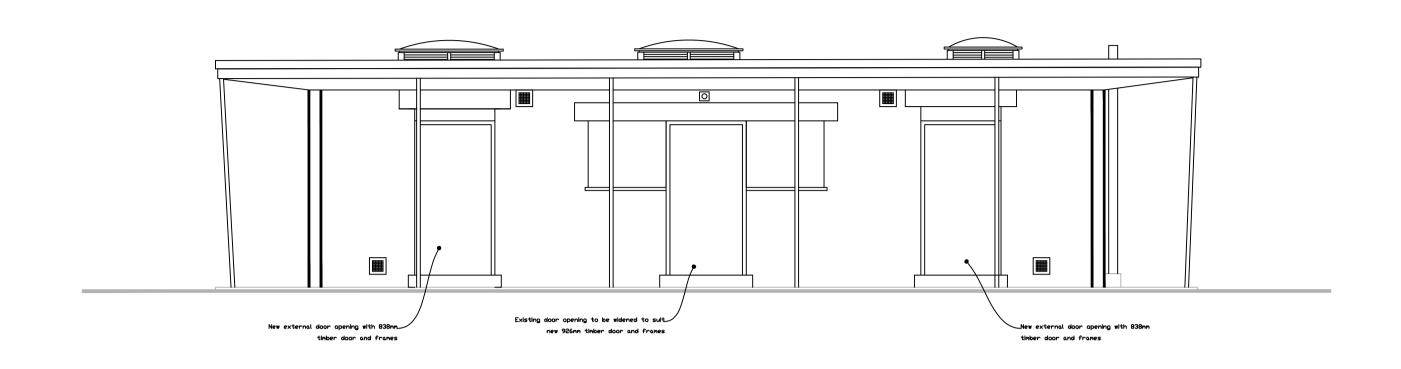
WEST

This map is based upon Ordnance Survey material with the permission of Ordnance Survey on behalf of the Controller of Her Majesty's Stationery Office.

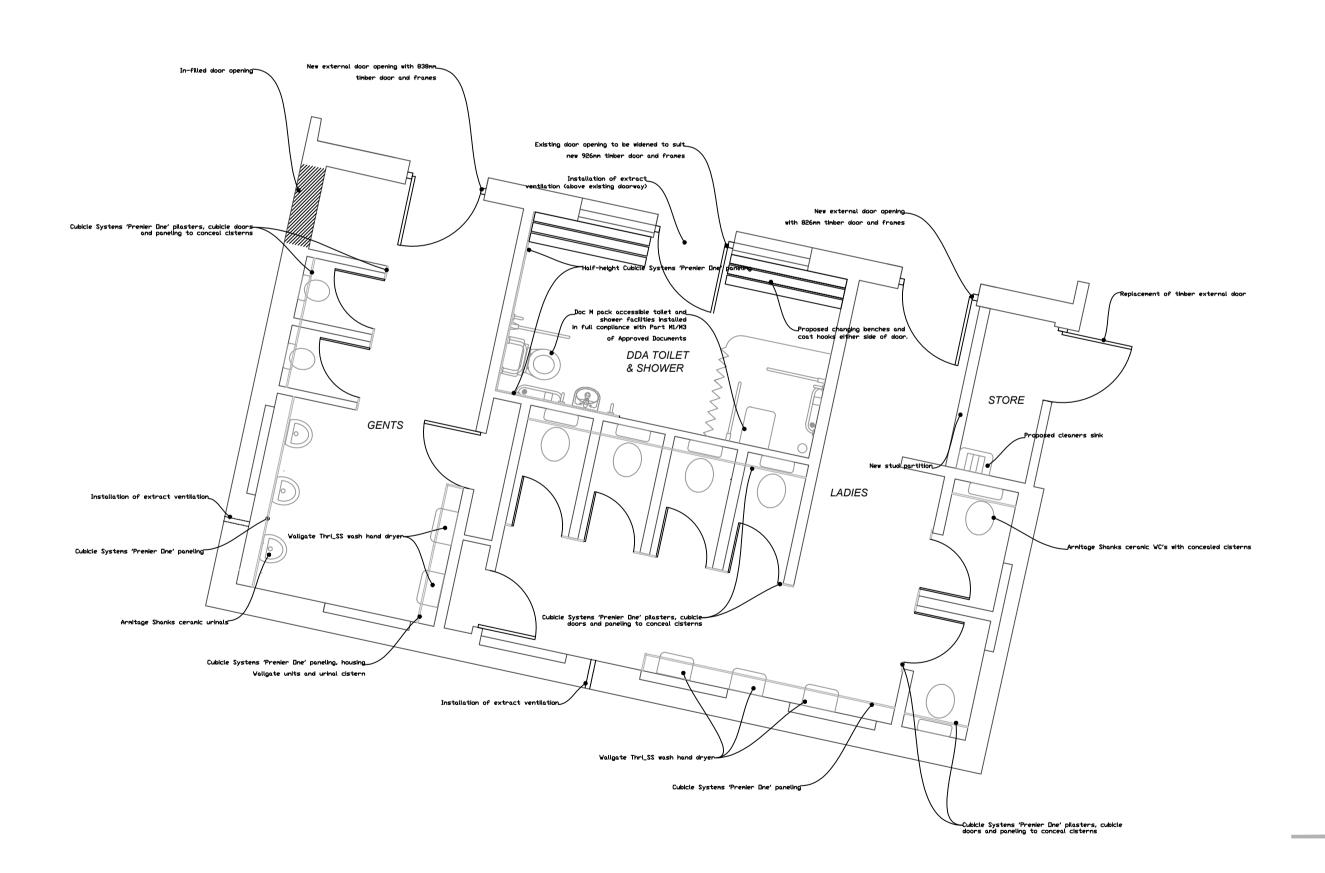
© Crown Copyright 2009. Unauthorised reproduction infringes Crown copyright and may lead to prosecution or civil proceedings.

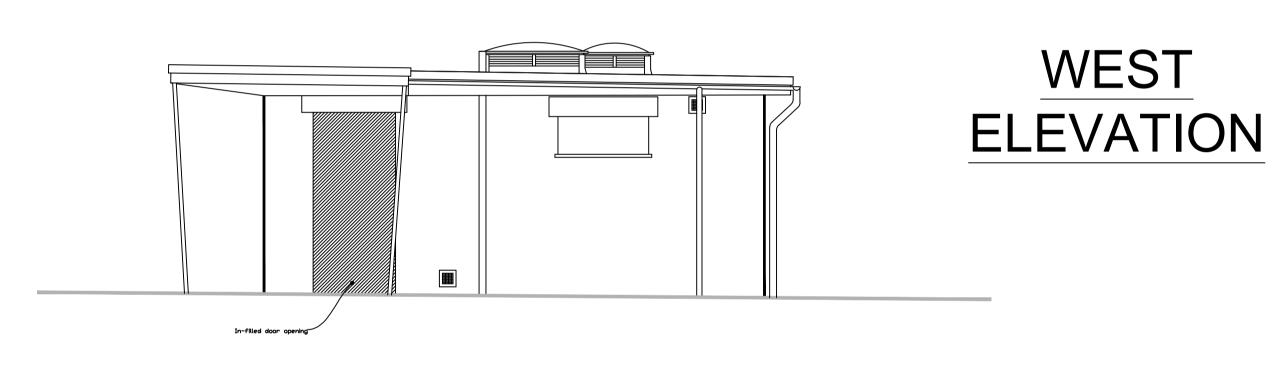
© Dorset County Council. LA 100019790. 2013.

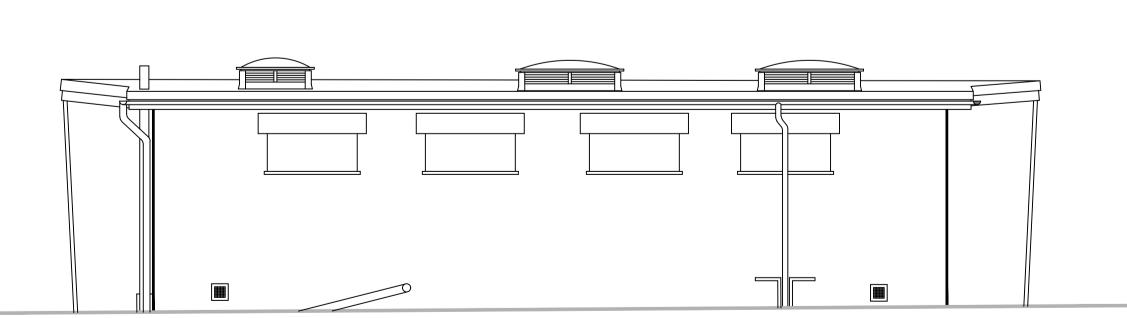
NORTH **ELEVATION**











SOUTH **ELEVATION**

Tender Issue Drawings

Dorset County Council Enabling communities in Dorset to thrive, now and for the future

Dorset Property

Princes House, Princes Street, Dorchester, Dorset DT1 1TP Telephone: 01305 225200, Facsimile: 01305 221919

Architects ● Engineers ● Project Managers Clerks of Works ● CDM Coordinators ● Surveyors

Swanage Town Council

Refurbishment of Toilets

Swanage Town Hall, High Street, Swanage BH19 2NZ

King Georges - Proposed

Main Beach Car Park, Swanage, Dorset BH19 1PW

Scale	Date	Drawn By	Filename
1:50 @ A1	Sept 2017	JPL	
Property ref	Pims No 005927	Drawing No KG002	Revision