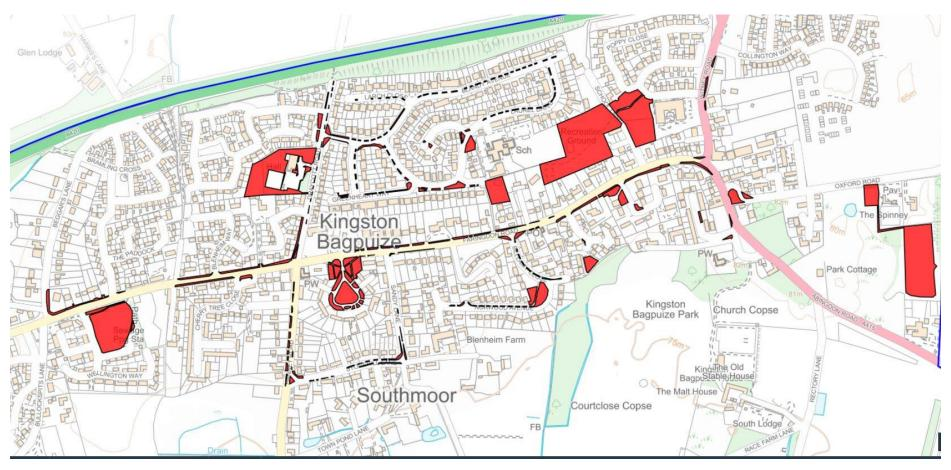
KINGSTON BAGPUIZE WITH SOUTHMOOR PARISH COUNCIL APPENDIX D – MAPS (GRASS CUTTING AREAS)

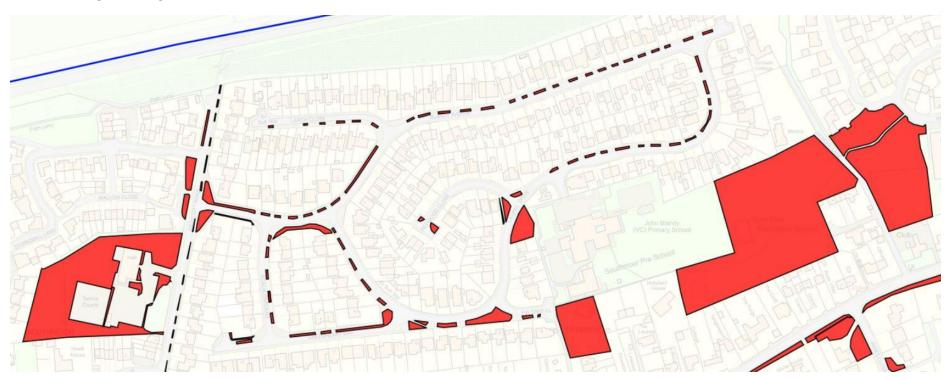
MAP A – overview of whole area



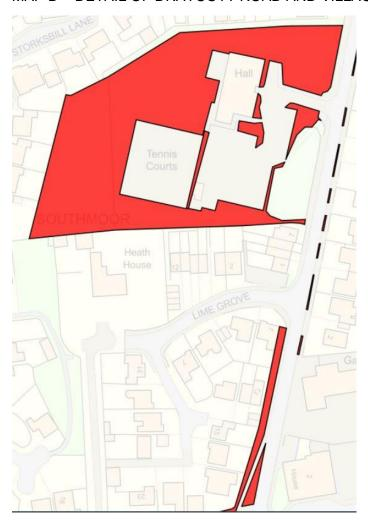
MAP B - BEGGARS LANE TO CHERRYTREE CLOSE, INCLUDING PUBLIC OPEN SPACE AT WELLINGTON WAY



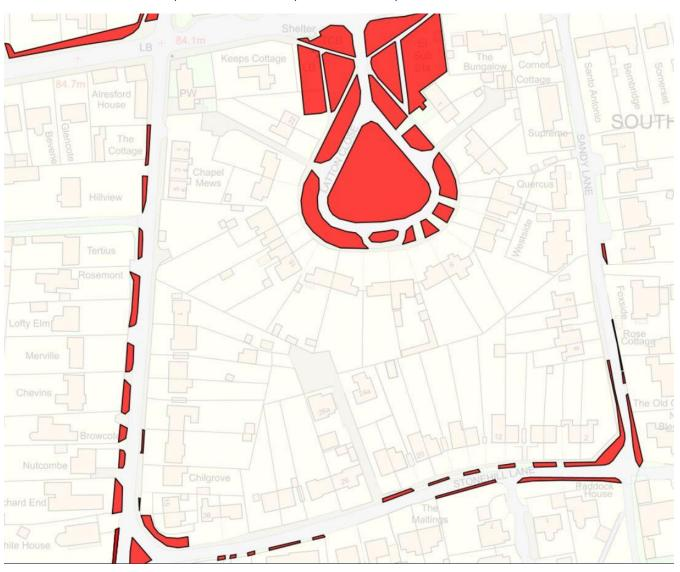
MAP C – VILLAGE HALL, DRAYCOTT ROAD, BLANDY ESTATE, PLAYGROUND, RECREATION GROUND, PUBLIC OPEN SPACE AT PETYPHER GARDENS



MAP D – DETAIL OF DRAYCOTT ROAD AND VILLAGE HALL GROUNDS



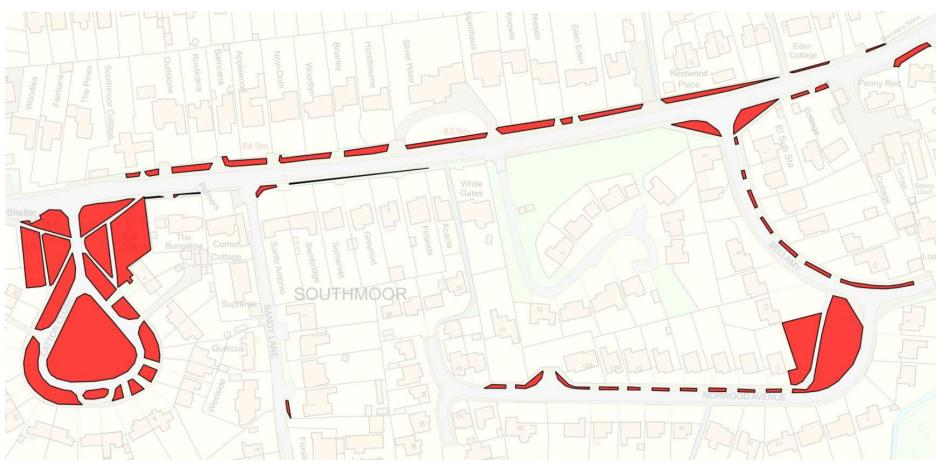
MAP E - HANNEY ROAD, LATTON CLOSE, SANDY LANE, STONEHILL LANE



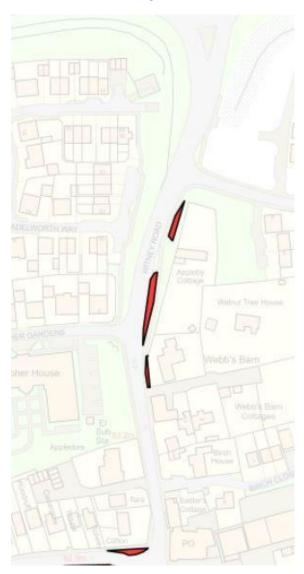
MAP F – FARINGDON ROAD EAST, STONEHOUSE CLOSE, RIMES CLOSE, FRAX CLOSE, MEMORIAL GREEN



MAP G – LATTON CLOSE (DUPLICATE), FARINGDON ROAD (MID), BELLAMY AVE, NORWOOD AVE



MAP H – WITNEY ROAD



MAP J – MILLENNIUM GREEN (COUNCIL-OWNED SECTION ONLY)

