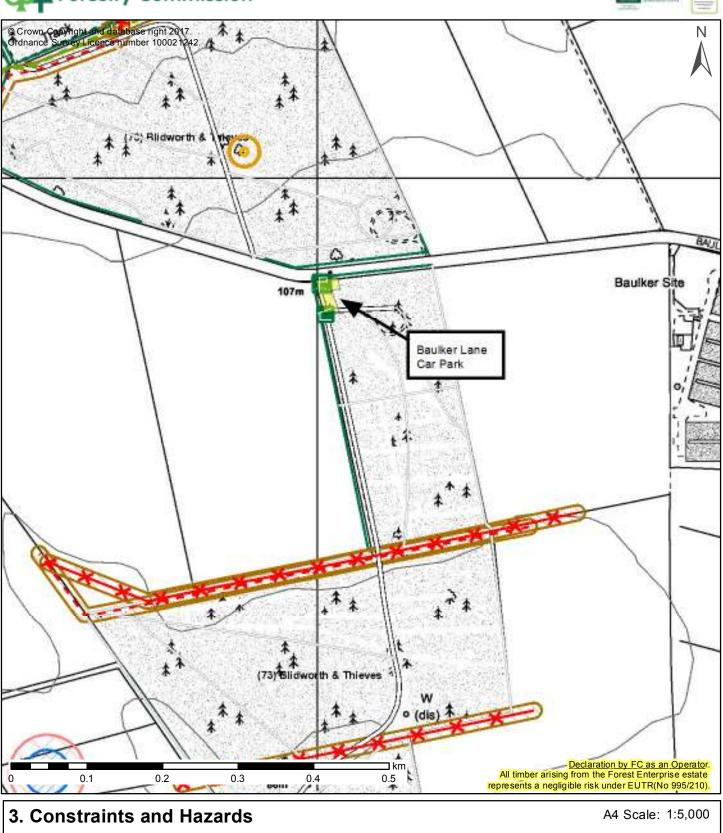


Contract Name:	Grass Cutting, Sherwood North & So	wood Oaks Valerie Coulton	
Contract No:	FEE/0398 Grass Cutting, Blidworth	Date Prepared:	01/03/2017
Framework/ Service Contract:		Contract Manager:	Valerie Coulton
Extent Name:	FEE/0398 Grass Cutting, Blidworth Constituting Status:		Open

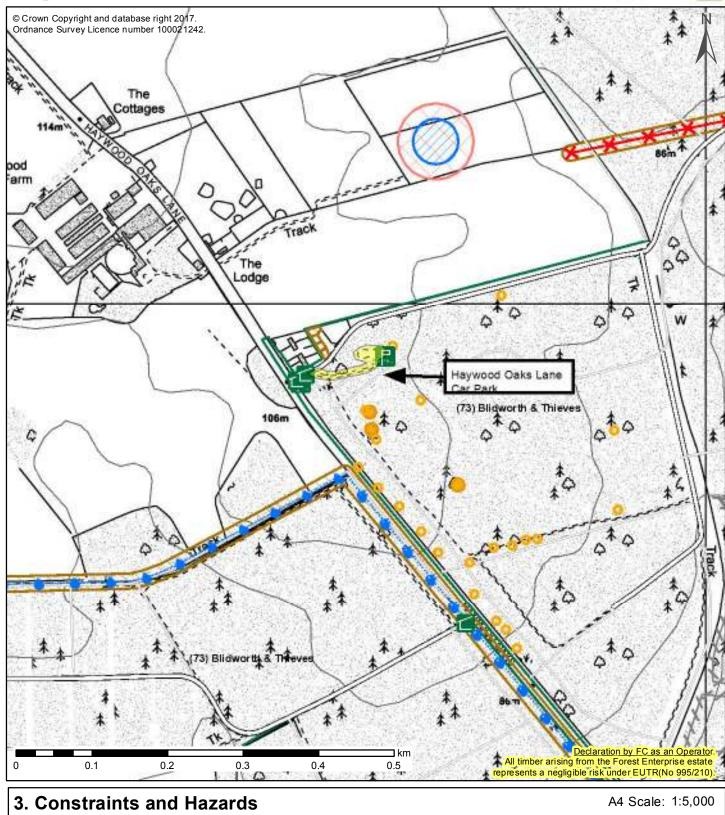




Forest District:	Central England	Contract Type:	Eng Service - Estate Maintenance - Vegetation Control
Contract Name:	Grass Cutting, Sherwood North & So	uth, Blidworth & Hay Prepared By:	/wood Oaks Valerie Coulton
Contract No:	FEE/0398 Grass Cutting, Blidworth	Date Prepared:	01/03/2017
Framework/ Service Contract:		Contract Manager:	Valerie Coulton
Extent Name:	FEE/0398 Grass Cutting, Constraints	Haywaeti Statks:1	Open



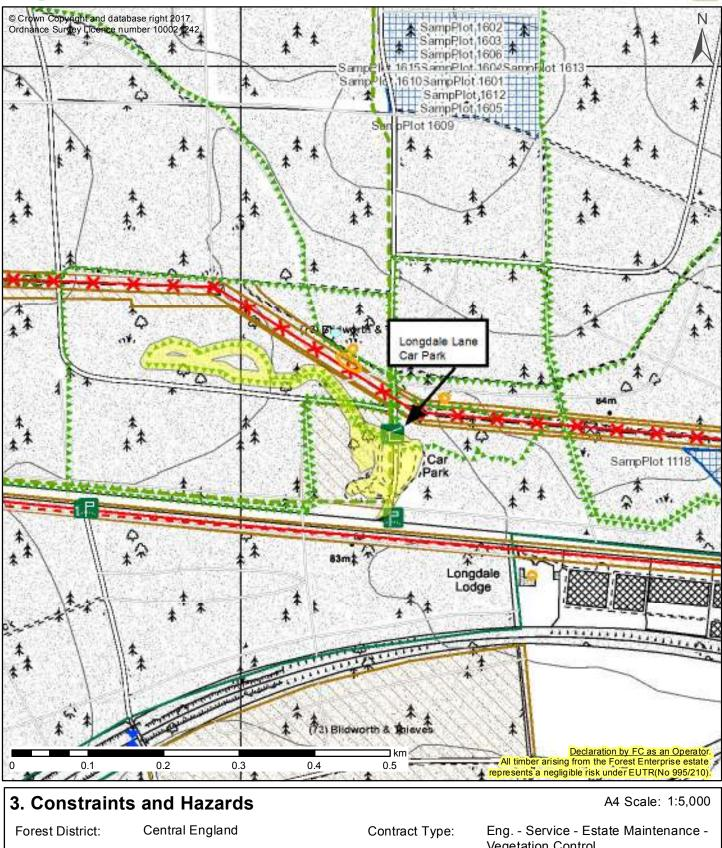




Forest District:	Central England	Contract Type:	Eng Service - Estate Maintenance - Vegetation Control
Contract Name:	Grass Cutting, Sherwood North & So	uth, Blidworth & Hay Prepared By:	wood Oaks Valerie Coulton
Contract No:	FEE/0398 Grass Cutting, Blidworth	Date Prepared:	01/03/2017
Framework/ Service Contract:		Contract Manager:	Valerie Coulton
Extent Name:	FEE/0398 Grass Cutting, Constraints	AANNI OEL SOAKS 2	Open







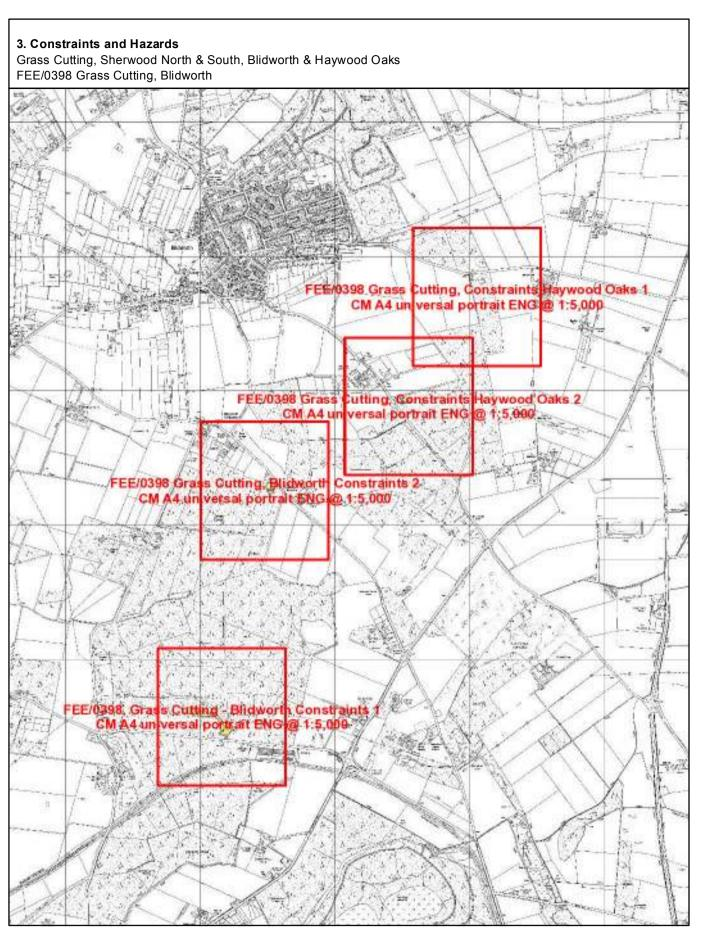
i oroot Biotriot.		Contract Type.	Vegetation Control
Contract Name:	Grass Cutting, Sherwood North & So	uth, Blidworth & Hay Prepared By:	wood Oaks Valerie Coulton
Contract No:	FEE/0398 Grass Cutting, Blidworth	Date Prepared:	01/03/2017
Framework/ Service Contract:		Contract Manager:	Valerie Coulton
Extent Name:	FEE/0398, Grass Cutting - Blidworth	Constractstatus:	Open

3. Constraints and Hazards

Grass Cutting, Sherwood North & South, Blidworth & Haywood Oaks FEE/0398 Grass Cutting, Blidworth

FEE/0398 Grass Cutting, Blidworth			
	Contract Areas	**	Recreation Routes
•	Signs - Prohibition	-	Forest Road Access Route
	Signs - Threshold	+	Off-Road Access Route
	Signs - Warning/Diversion		Drains
	Signs - Other		Watercourses
-	Goalposts	\boldsymbol{H}	Fences (Eng.)
∞	Art Feature		Other Trails
	Built Feature	-	Ranger Access
A	Exercise	= ·	Third Party Access
▲	Forest Entrance		Rides
xx	Forest Furniture	<u> 20.00</u>	Walls
	Miscellaneous	=	Roads
Λ	Play Equipment	\boxtimes	No Go Areas
	Signage	Z	Heritage Features Impact Zone
2 ⁰⁰¹ le	Viewpoint	Z	Heritage Designations Impact Zone
Ť	Masts/Aerials		Conservation Sites Impact Zone
	Dams		Orienteering
T	Culverts		Shelter building
- -	Fords		Off road cycling
Ē	Bridges		Hunting
	Water Supply Points		Climbing
R	Mineshafts		Forest School
	Heritage Features		Wild camp area
	Battlefield		FR Experiment Sites
	Listed Building		Agreements (Active)
	Other	E	Mine Areas
	Park and Garden		Quarries
	Scheduled Monument	2	Reservoirs
	Conservation Sites		Open Water
4	Overhead powerline		Soft Ground Areas
2	Underground powerline		Steep Ground Areas
	Gas Pipelines		Sites of Special Scientific Interest (SSSI) (Eng.)
_	PROW (Eng.)		Special Protection Areas (SPA) (Eng.)
-	Overhead telephone or fibreoptic	2	Ramsar Sites (Eng.)
	Underground telephone or fibreoptic		Special Areas of Conservation (SAC) (Eng.)
<u>.</u>	Water Pipelines	Ш	Blocks
-			OS 50k Contours (GB)





Contract Areas

