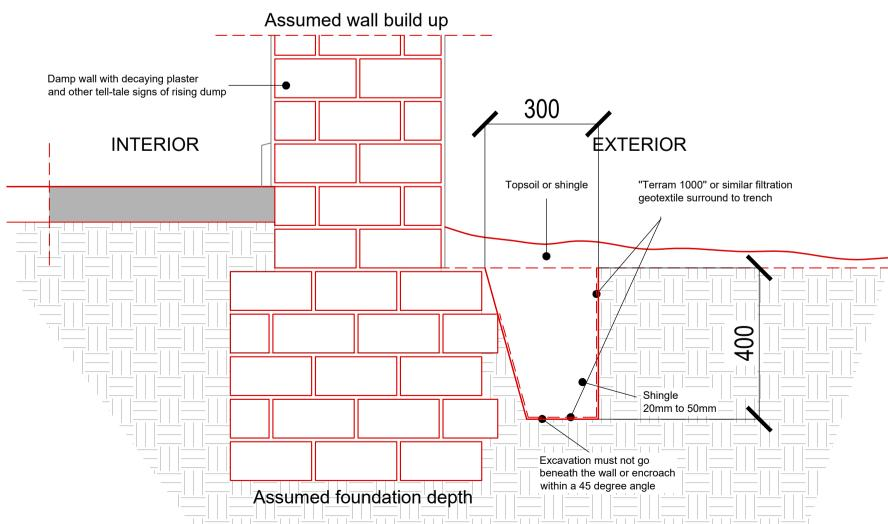


PROPOSED FRENCH DRAIN AREA

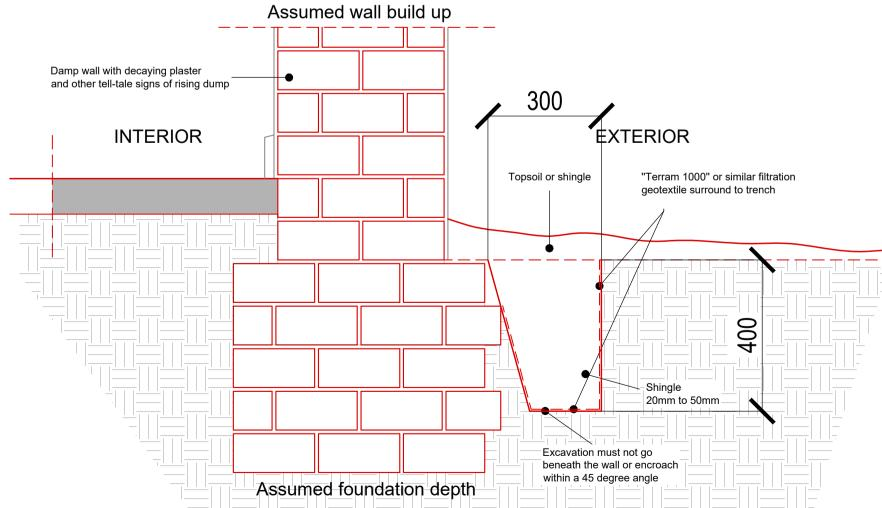
1 0 1 2 3 4 5 SCALE 1:100 m



PROPOSED DRAIN DETAIL

SCALE @ 1:10

100 0 100 200 300 400 500 SCALE 1:10 mm



DISCLAIMER NOTES:

• THIS DOCUMENT IS COPYRIGHT OF THE ORIGINATOR AND MUST BE TREATED AS CONFIDENTIAL

• THIS DOCUMENT MUST NOT BE ALTERED, REPRODUCED OR DISTRIBUTED WITHOUT PRIOR WRITTEN CONSENT OF THE ORIGINATOR

• THIS DOCUMENT MUST NOT BE ALTERED - THE ORIGINATOR ACCEPTS NO RESPONSIBILITY FOR ANY DISCREPANCIES ARISING AS A RESULT OF THE ORIGINATORS INFORMATION BEING ALTERED BY OTHERS

• ANY DISCREPANCY MUST BE REPORTED TO THE ORIGINATOR • DO NOT SCALE THIS DOCUMENT - USE FIGURED DIMENSIONS ONLY

• ALL DIMENSIONS MUST BE CHECKED ON SITE PRIOR TO COMMENCEMENT OF ANY RELATED • THIS DOCUMENT MUST BE READ IN CONJUNCTION WITH ALL SUPPORTING DOCUMENTS PRODUCED BY THE ORIGINATOR AND OTHER PROJECT DISCIPLINES

• THE ORIGINATOR ACCEPTS NO RESPONSIBILITY FOR THE ACCURACY OF BACKGROUND INFORMATION PRODUCED BY THIRD PARTIES - THIS MUST BE TREATED AS INDICATIVE

• USERS OF THIS DOCUMENT ARE RESPONSIBLE FOR CHECKING WHICH REVISION IS • THE DOCUMENT STATUS "INFORMATION" OR "PRELIMINARY", INDICATES THAT THIS DRAWING IS FOR REFERENCE PURPOSES ONLY - THE ORIGINATOR WILL ACCEPT NO RESPONSIBILITY FOR THE COMPLETENESS OF INFORMATION UNDER THIS STATUS


• THE DOCUMENT STATUS "RECORD" OR "AS BUILT" HAS BEEN PREPARED, IN PART, BASED UPON INFORMATION FURNISHED BY OTHERS. WHILE THIS INFORMATION IS BELIEVED TO BE RELIABLE, THE ORIGINATOR ASSUMES NO RESPONSIBILITY FOR THE ACCURACY OF THIS "RECORD" OR "AS BUILT" DOCUMENT OR FOR ANY ERRORS OR OMISSIONS THAT MAY HAVE BEEN INCORPORATED INTO IT AS A RESULT OF INCORRECT INFORMATION PROVIDED TO THE ORIGINATOR. THOSE RELYING ON THE "RECORD" OR "AS BUILT" DOCUMENT ARE

DRAWING NOTES:

ARE IDENTIFIED ON THIS DRAWING USING THE FOLLOWING SYMBOL IDENTIFIED TO THE RIGHT WITH BRIEF ACCOMPANYING TEXT. FOR FURTHER DETAILS OF THE RISKS IDENTIFIED BY DESIGNERS, REFERENCE SHOULD BE MADE TO CDM HAZARD

ADVISED TO OBTAIN INDEPENDENT VERIFICATION OF ITS ACCURACY

-French Drain proposed area



ORIGINATOR:

PROPERTY & CONSTRUCTION CONSULTANTS

THE COWYARDS BLENHEIM PARK OXFORD ROAD WOODSTOCK, OX20 1QR

TEL: 01993 815000

WWW.RIDGE.CO.UK



IN ASSOCIATION WITH:

The Garth PPM Works Co-ordination The Garth, Launton Road, Bicester OX26 6PS

PROPOSED FRENCH DRAIN AREA AND DETAIL

CTATIO.					
CHECKED BY:	RG	DATE:	07/07/2020		
DRAWN BY:	AFL	SCALE:	as shown	@ A1	

INFORMATION

DRAWING No:

ORG: ZONE: LEVEL: TYPE: ROLE: NUMBER: REV: |5012701|RDG| XX | 00 | PL | B | 0110 |